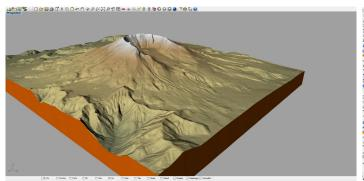
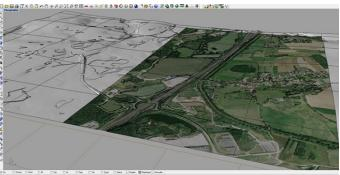
RhinoTerrain is a plugin for generation, editing and analysis of accurate 3D terrain models for use in Architecture, Survey, Civil Engineering and Landscaping practices plus support for output to 3d printers.





Key Features

Fast terrain creation

Support for input using points, lines and curves with HardBreaklines and SoftBreakline options. RhinoTerrain will work with very large data sets at speed, supporting several million input points.

True terrain visualization

OrthoPhoto mapping with geographical referencing for true terrain visualization or 3d printing.

Contour curve generation

Supporting automatic contour height annotation, making full use of multicore processors for larger terrains.

Slope and height gradient analysis

User defined color gradient options, producing beautiful images.

Terrain Importer

USGS DEM (Digital Elevation Model) and ArcView ShapeFile importer.

Viewshed analysis

Find quickly all the parts of a terrain which are visible from a specified location.

Cut and Fill computation

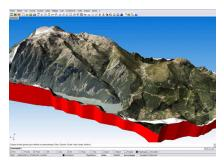
Compute cut and fill volume between two terrains.

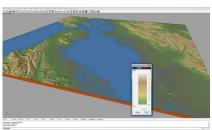
Terrain tiling

Easily divide a terrain in rectangular parts and automatically assigned Orthophoto.

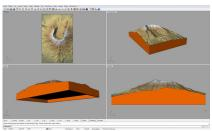
3D printing support

Extract any part of a terrain and send it to a 3D Zcorp Printer as easy as printing a document.









For more information and to download a free evaluation, please visite www.rhinoterrain.com

Contact

SARL RhinoTerrain 35, chemin Tête du Costet 88400 Gerardmer FRANCE tél:00 333 29 60 91 55 contact@rhinoterrain.com





